





# **BUSCONNECTS DUBLIN CORE BUS CORRIDORS INFRASTRUCTURE WORKS**

# BELFIELD / BLACKROCK TO CITY CENTRE CORE BUS CORRIDOR SCHEME

## PROPOSED SURFACE WATER DRAINAGE WORKS

### **DRAWING SERIES NUMBER(S)**

BCIDC-ARP-DNG\_IX-1415\_XX\_00-DR-CD-0001

BCIDC-ARP-DNG\_RD-1415\_XX\_00-DR-CD-1001-1004

BCIDC-ARP-DNG\_KP-1415\_XX\_00-DR-CD-0001

BCIDC-ARP-DNG\_RD-1415\_XX\_00-DR-CD-0001 to 0023

### **DRAWING SERIES DESCRIPTION**

BELFIELD \ BLACKROCK TO CITY CENTRE CORE BUS CORRIDOR SCHEME. PROPOSED SURFACE WATER DRAINAGE WORKS. COVER SHEET

BELFIELD \ BLACKROCK TO CITY CENTRE CORE BUS CORRIDOR SCHEME. OVERALL CATCHMENT AREAS

BELFIELD \ BLACKROCK TO CITY CENTRE CORE BUS CORRIDOR SCHEME. PROPOSED SURFACE WATER DRAINAGE WORKS. KEY PLAN



ISSUE FOR PHASE 4: PLANNING

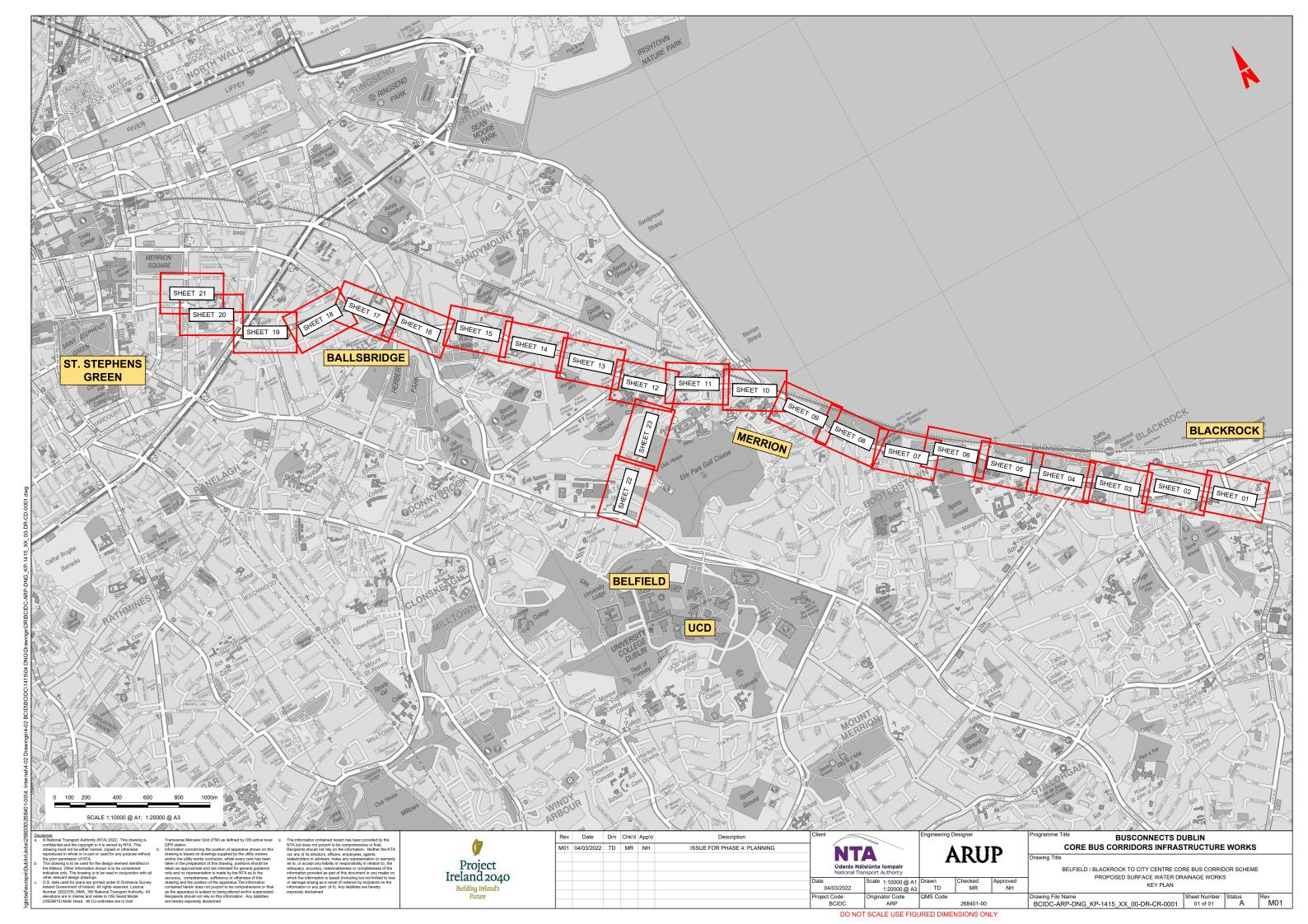
**ARUP** 

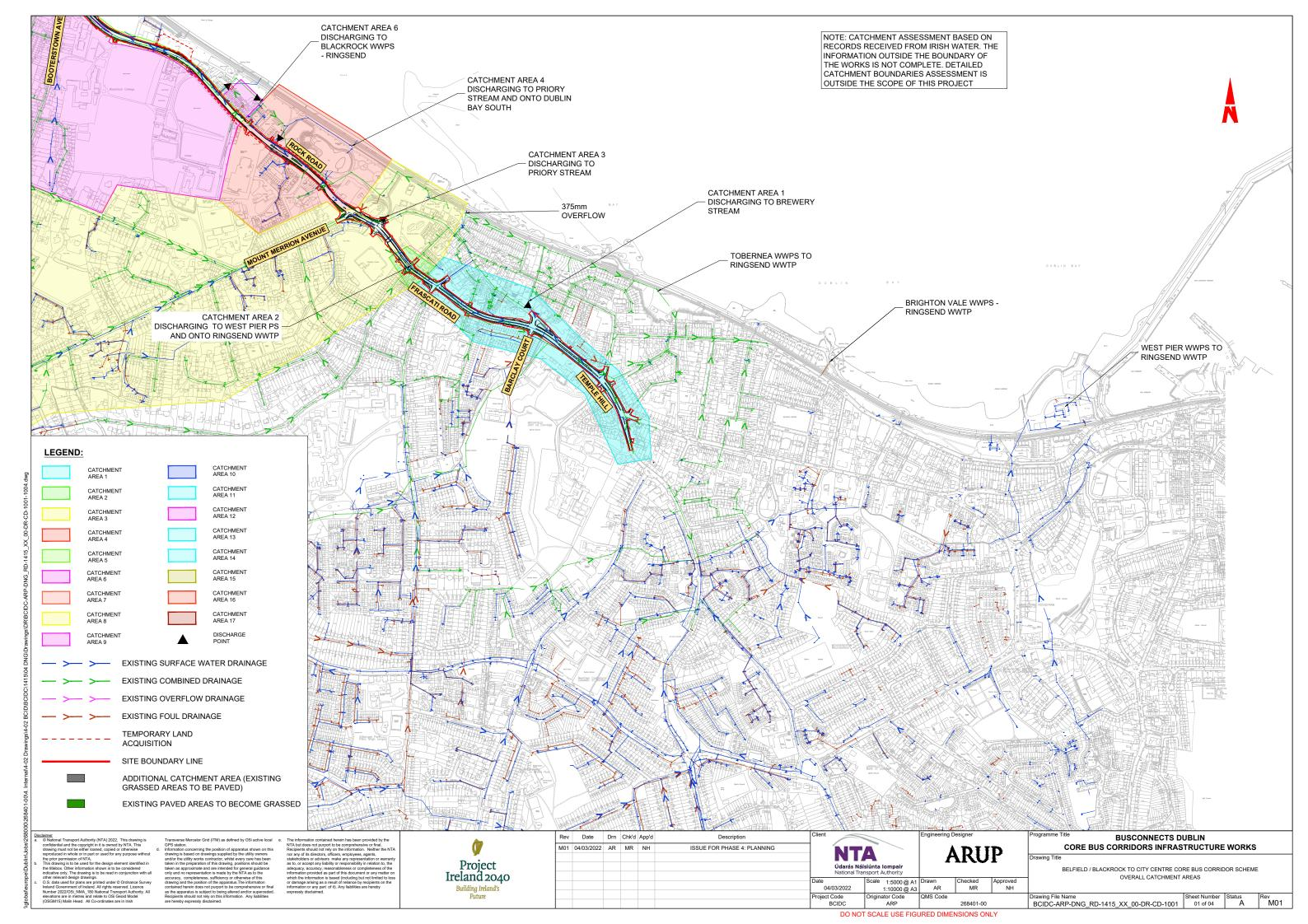
CORE BUS CORRIDORS INFRASTRUCTURE WORKS

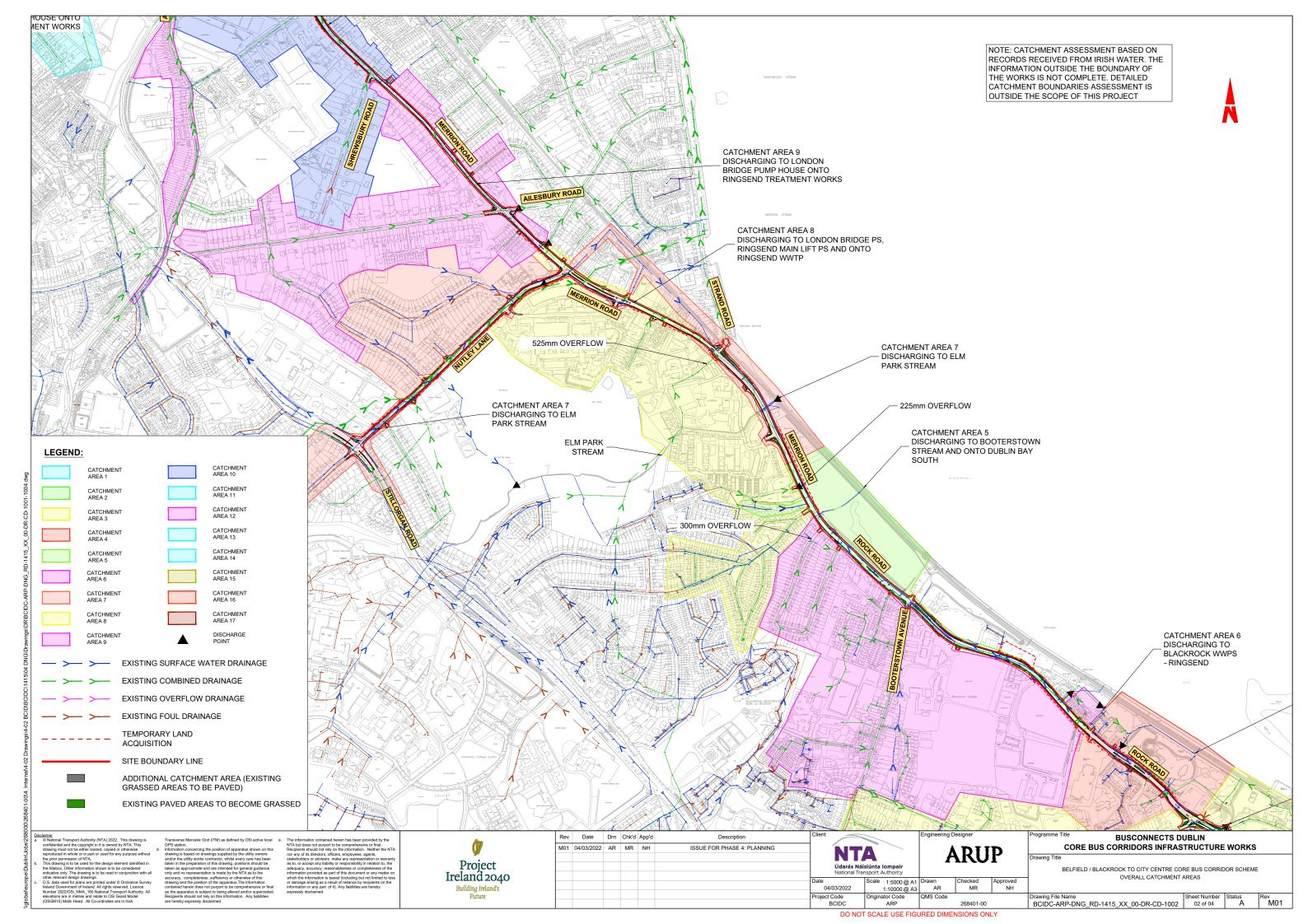
 Drawing File Name
 Sheet Number

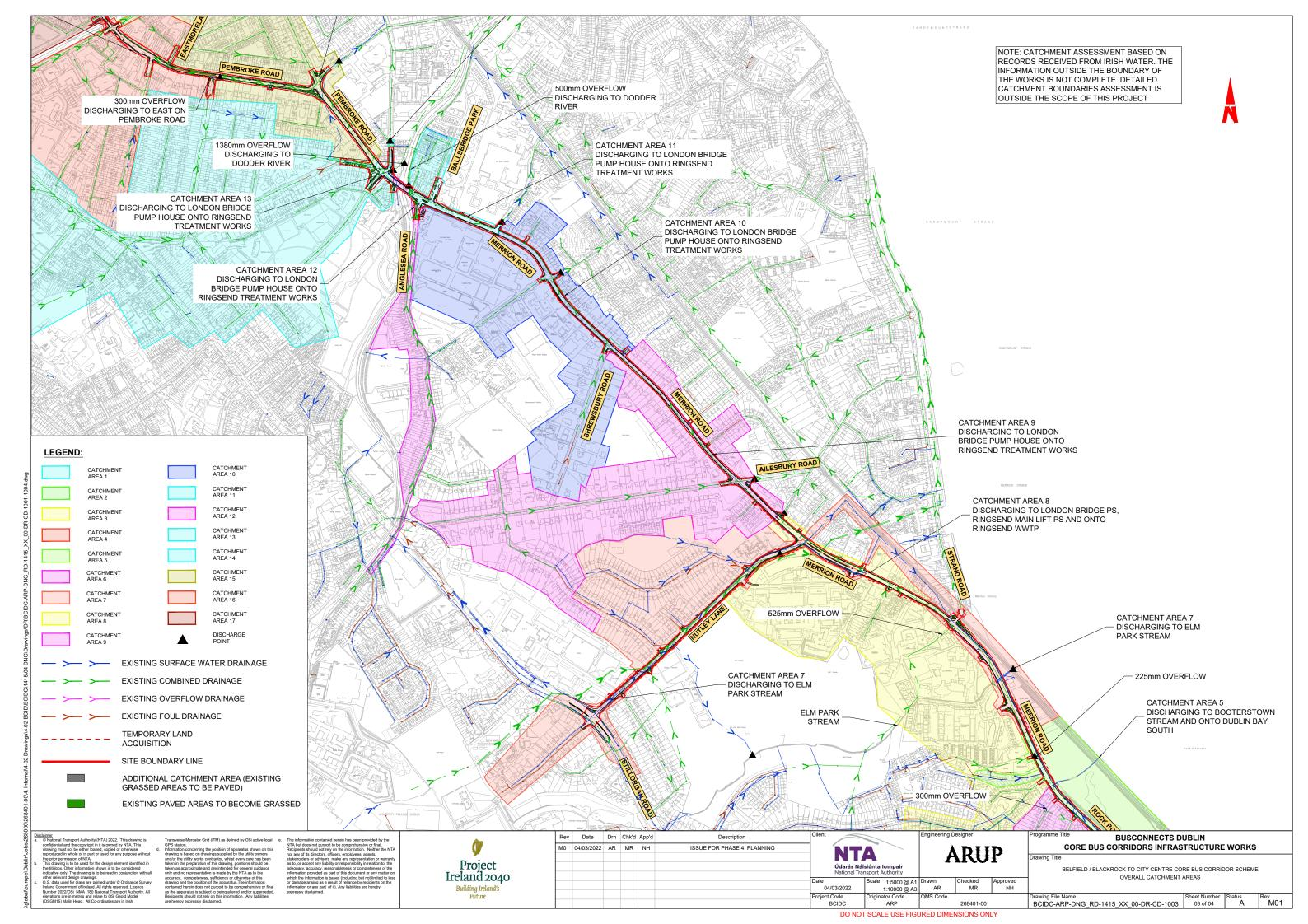
 BCIDC-ARP-DNG\_IX-1415\_XX\_00-DR-CD-0001
 01 of 01

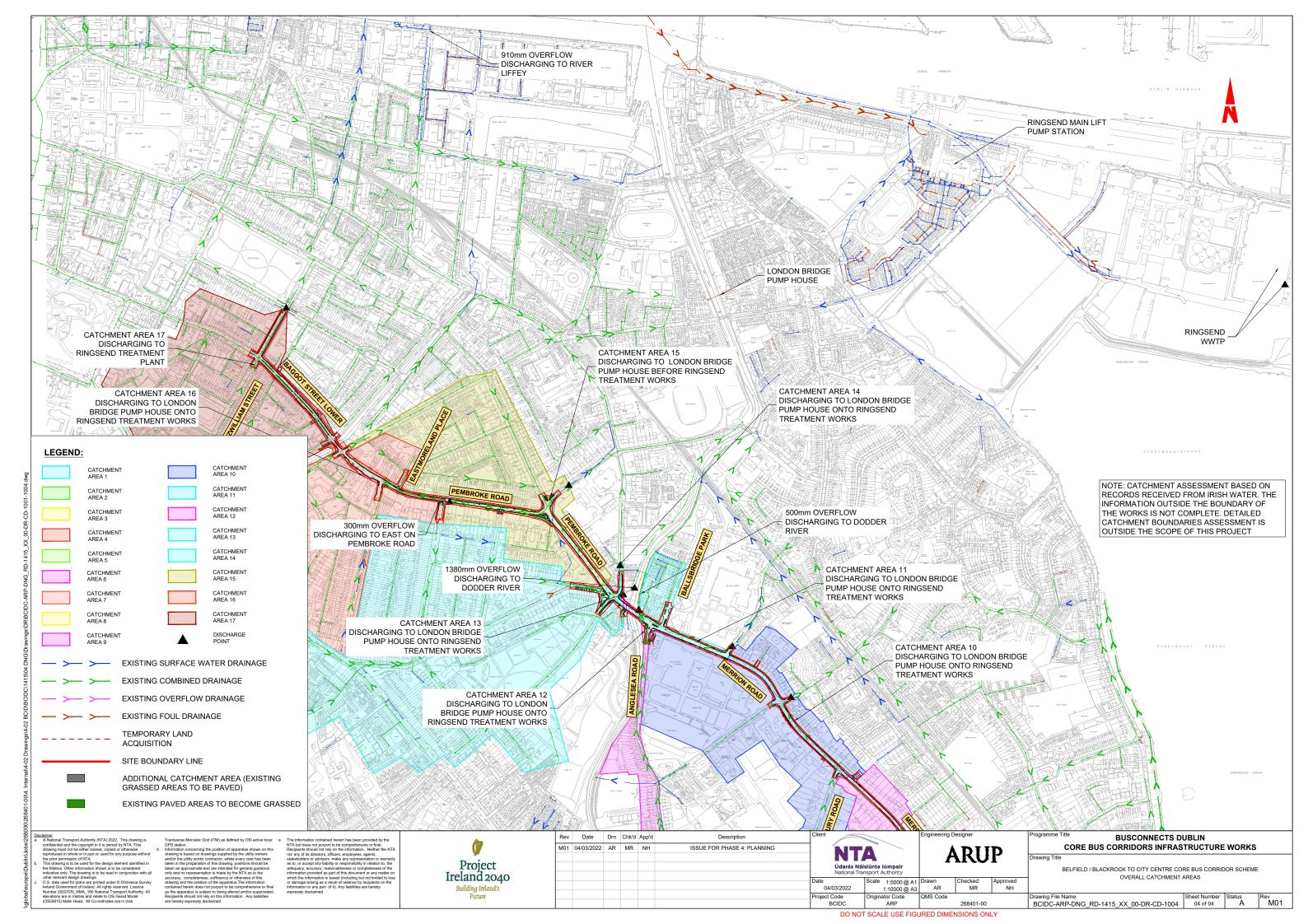
BELFIELD / BLACKROCK TO CITY CENTRE CORE BUS CORRIDOR SCHEME PROPOSED SURFACE WATER DRAINAGE WORKS COVER SHEET

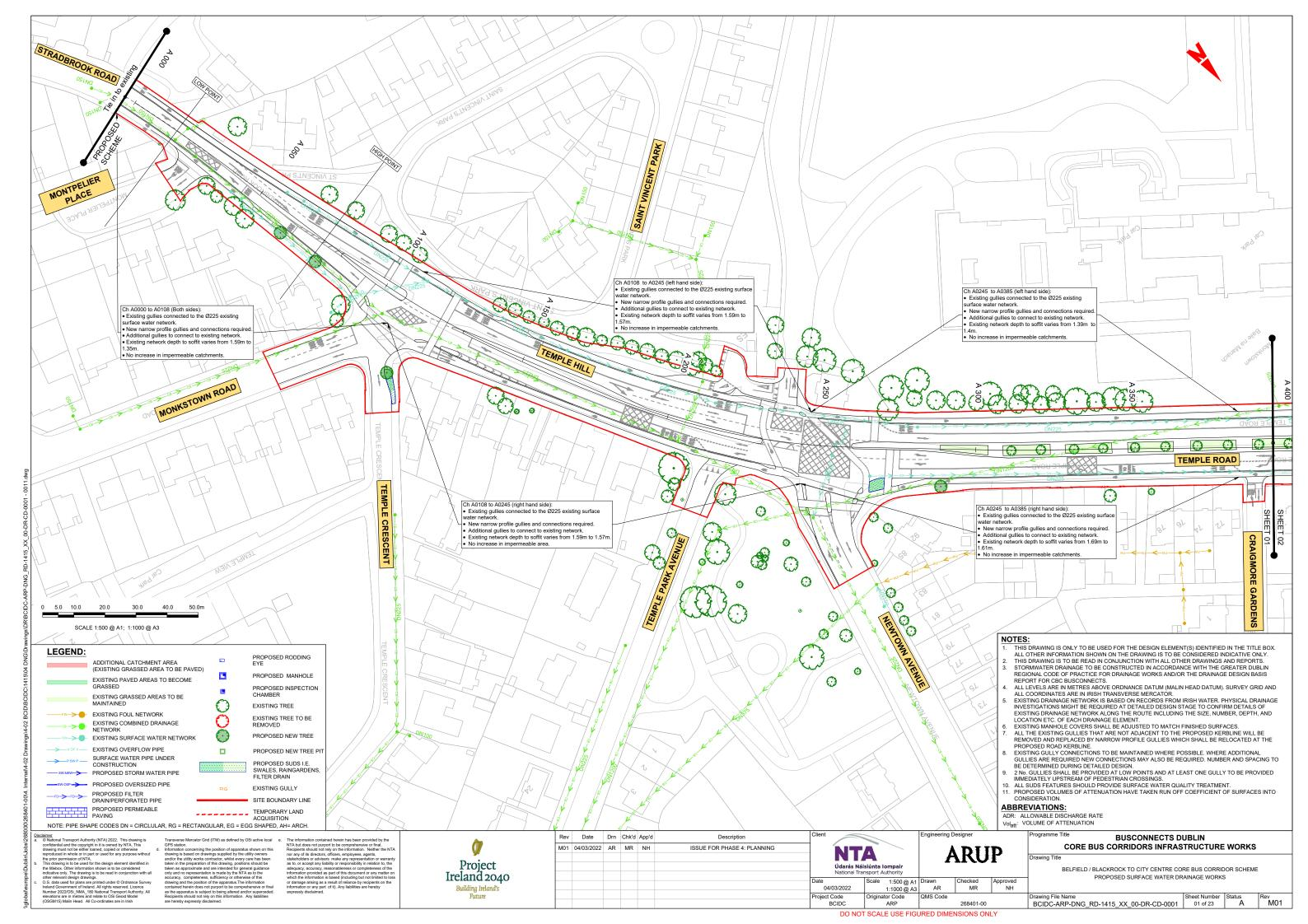


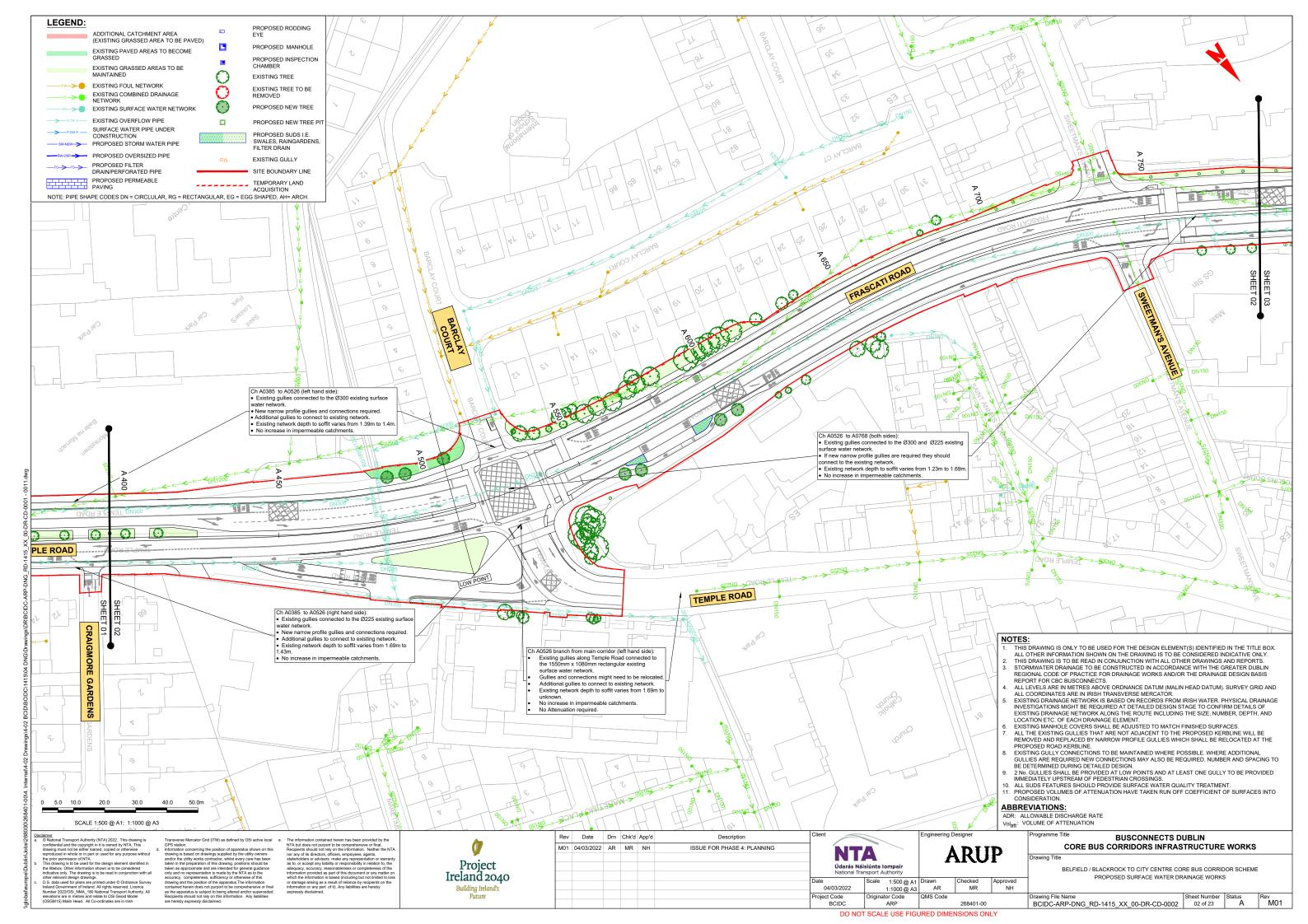


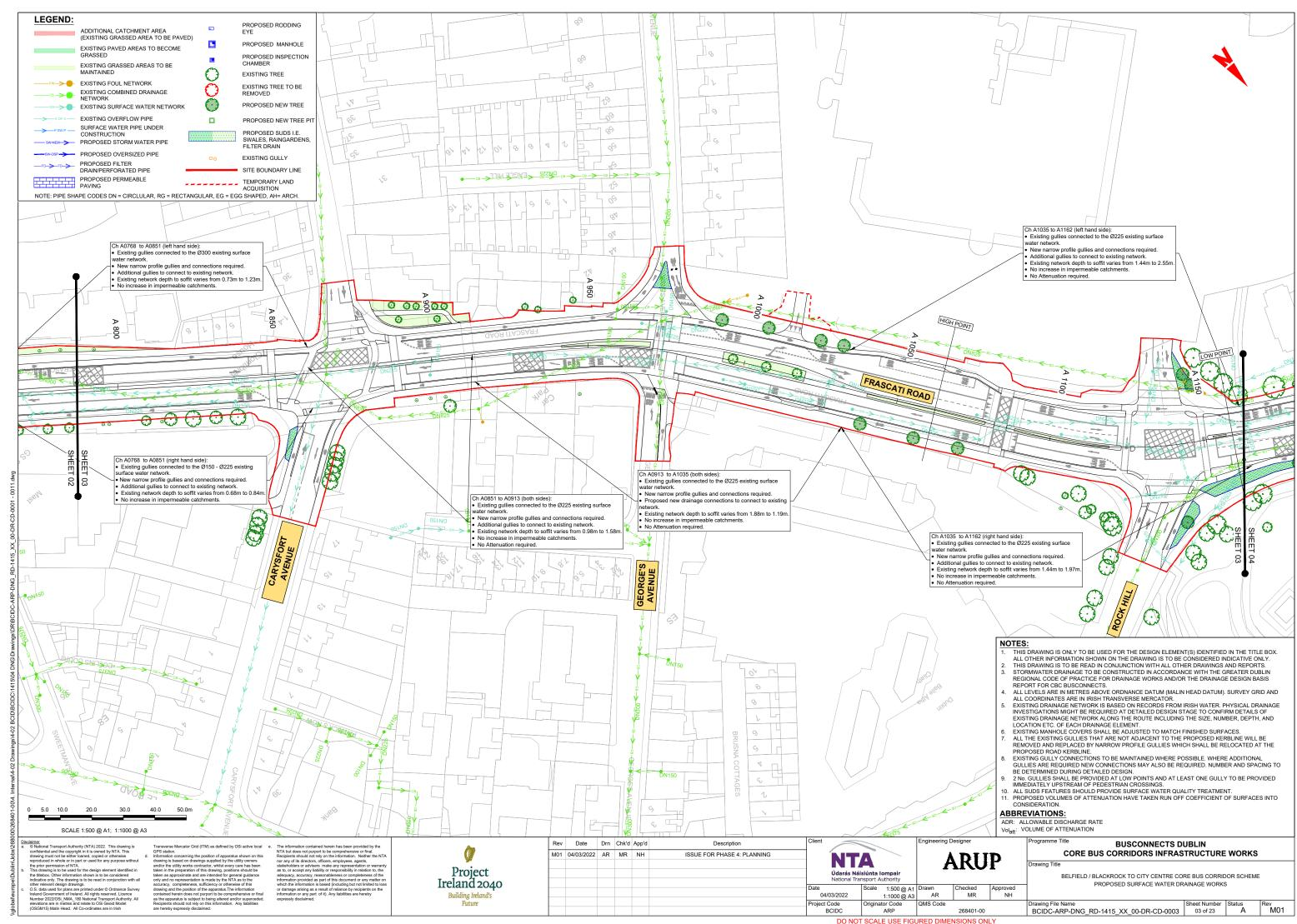


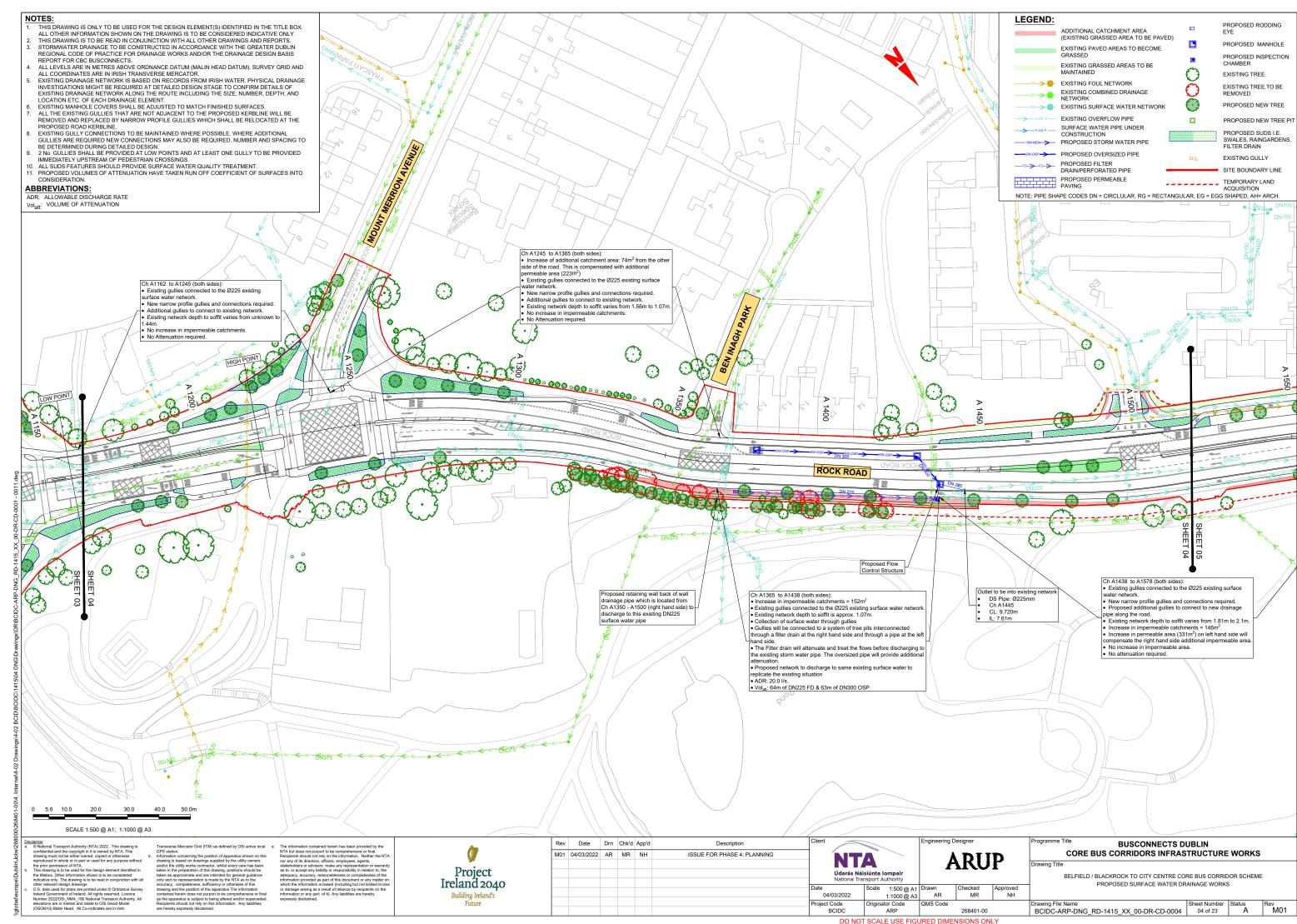


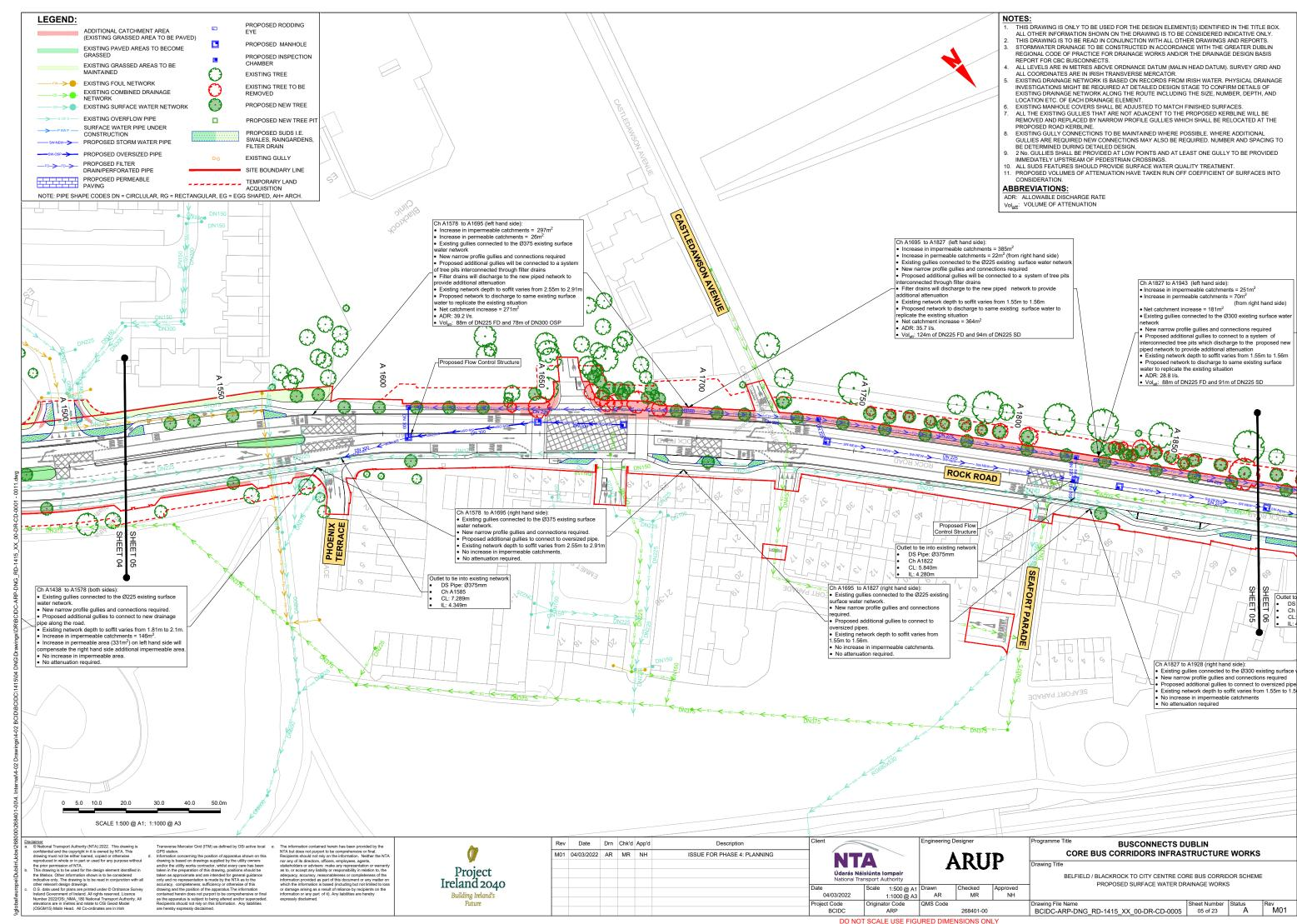


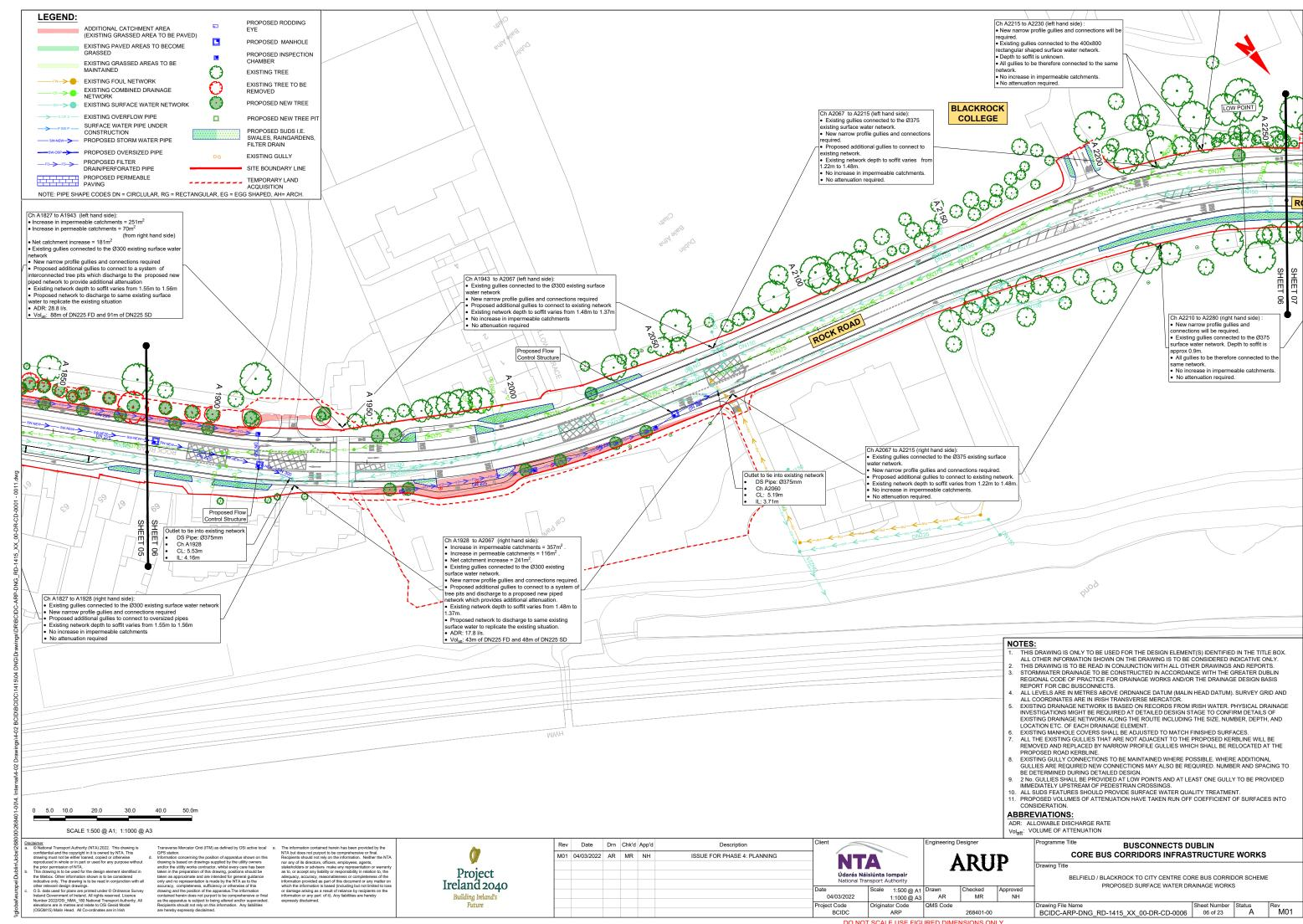


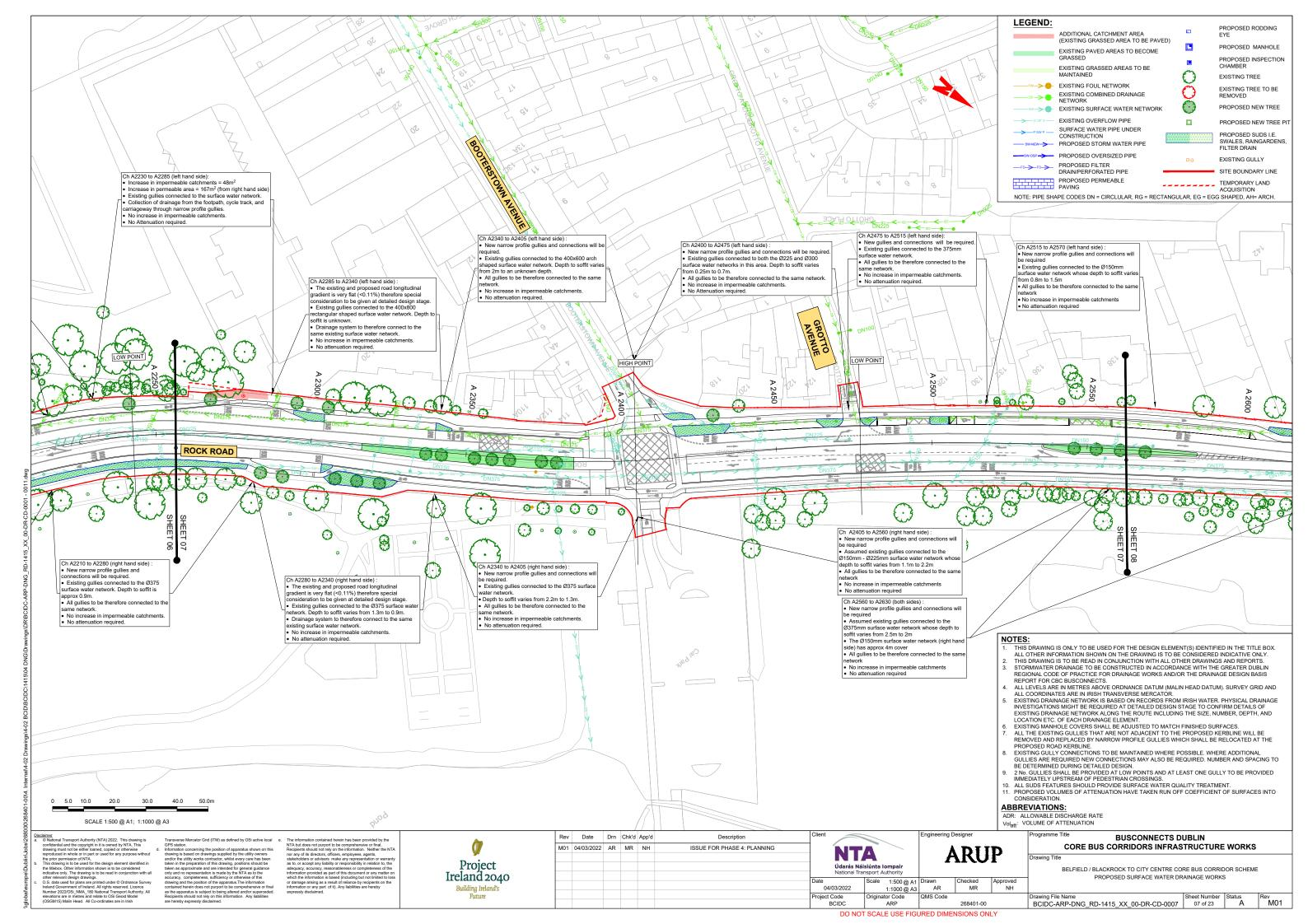


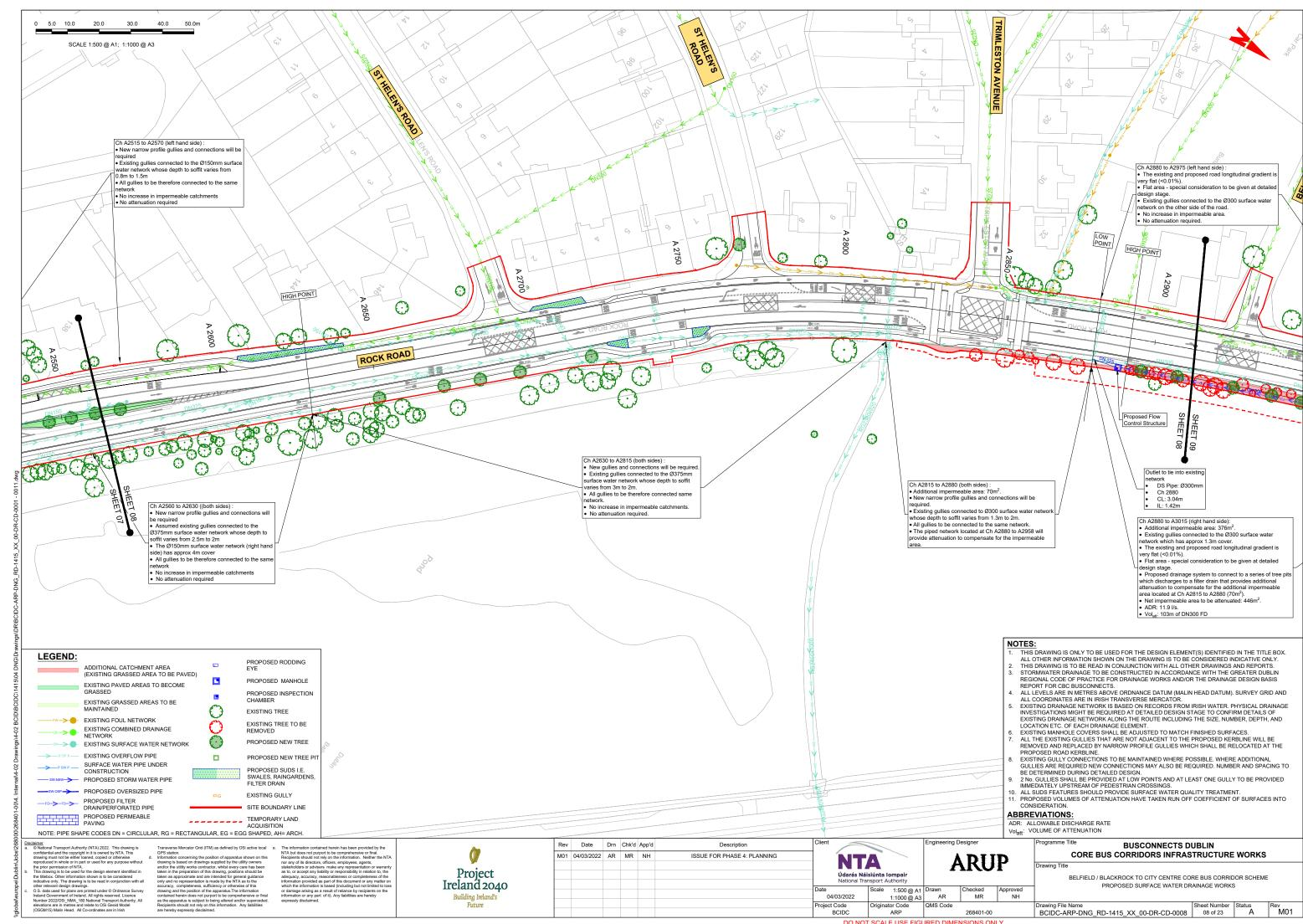












DO NOT SCALE USE FIGURED DIMENSIONS ONLY

